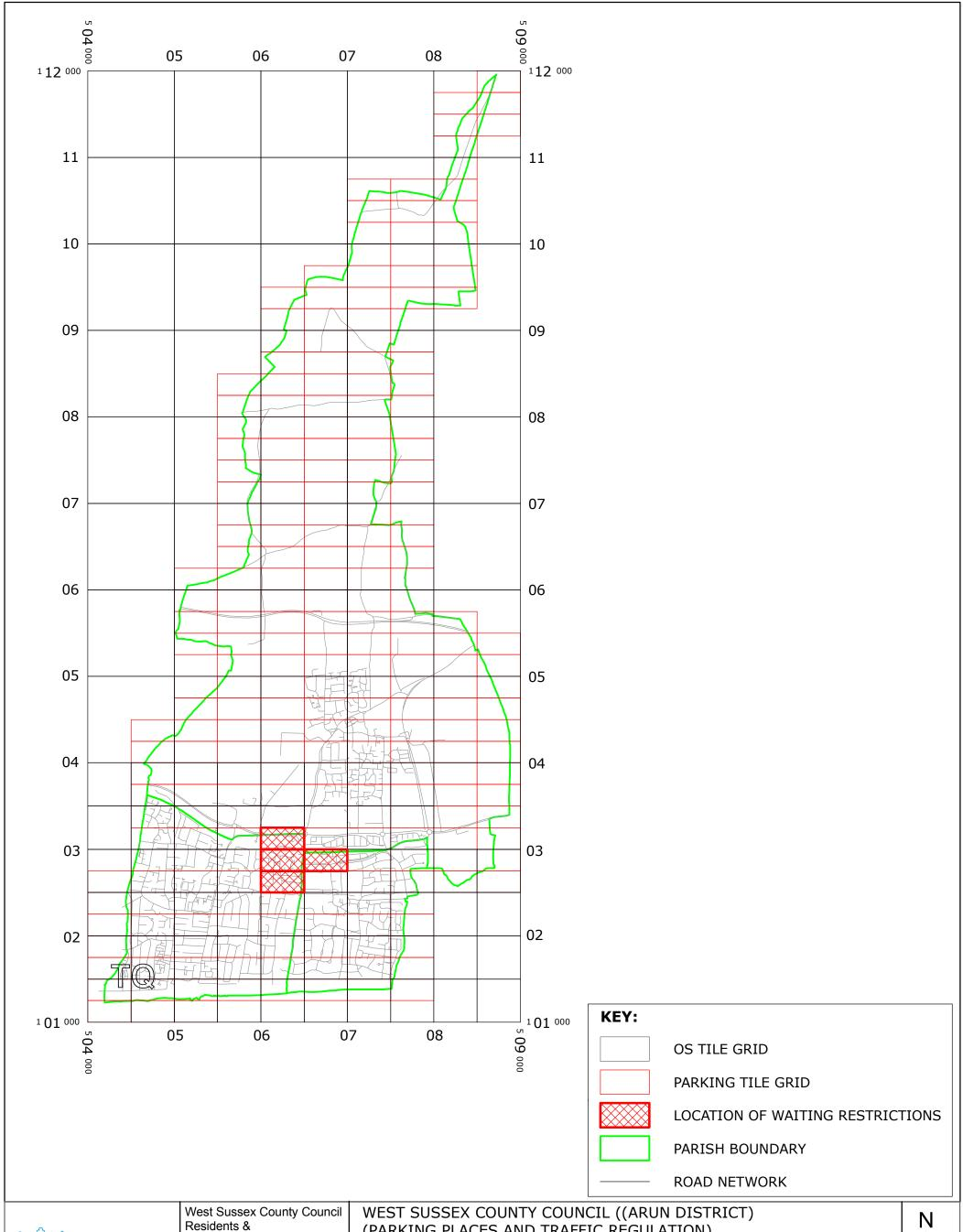
WEST SUSSEX COUNTY COUNCIL ((ARUN DISTRICT) (PARKING PLACES AND TRAFFIC REGULATION) (CONSOLIDATION) ORDER 2010) (ANGMERING: WORTHING ROAD AMENDMENT) ORDER 2016



ANGMERING, EAST PRESTON & RUSTINGTON: LOCATION OF WAITING RESTRICTIONS





Environmental Services The Grange, Tower Street Chichester West Sussex PO19 1RH

(PARKING PLACES AND TRAFFIC REGULATION)

(CONSOLIDATION) ORDER 2010)

(ANGMERING: WORTHING ROAD AMENDMENT) ORDER 2016

LOCATION OF WAITING RESTRICTIONS

SCALE: 1:40,000 DATE: 14/03/2016

Key for Waiting Restrictions

All areas over which the provision of the orders apply are defined by the shaded areas as shown on the following plans plus a contiguous area not indicated on the plans of verge and/or footway between the carriageway edge and the highway boundary. The plans in this schedule are based upon grid references of the Ordnance Survey National Grid defined by the OSGB 36 triangulation.

Prohibition of waiting at any time



Free Limited Waiting



Clearways



WEST SUSSEX COUNTY COUNCIL ((ARUN DISTRICT) (PARKING PLACES & TRAFFIC REGULATION) (CONSOLIDATION) ORDER 2010)

(EAST PRESTON: WORTHING ROAD AND VARIOUS ROADS AMENDMENT) ORDER 2016

West Sussex County Council in exercise of their powers under-Sections 1 (1) 2 (1) and (2), 4 (2), 45, 46, 49 and 53 and Part IV of Schedule 9 of the Road Traffic Regulation Act 1984 ("the Act") as amended and of all other enabling powers and after consultation with the Chief Officer of Police in accordance with Part III of Schedule 9 to the Act hereby make the following Order:-

- 1. This Order shall come into operation on the Fourteenth day of March 2016 and may be cited as "West Sussex County Council ((Arun District) (Parking Places & Traffic Regulation) (Consolidation) Order 2010) (East Preston: Worthing Road and Various Roads Amendment) Order 2016".
- 2. The "West Sussex County Council (Arun District) (Parking Places & Traffic Regulation) (Consolidation) Order 2010" is hereby amended by the replacement of the plans specified in the First Schedule to this Order, with the plans specified in the Second Schedule, attached hereto.

FIRST SCHEDULE Plans to be Replaced

TQ0602NEN (Issue Number 1) TQ0602NWN (Issue Number 2) TQ0602NWS (Issue Number 1) TQ0603SWS (Issue Number 2)

SECOND SCHEDULE Replacement Plans

TQ0602NEN (Issue Number 2) TQ0602NWN (Issue Number 3) TQ0602NWS (Issue Number 2) TQ0603SWS (Issue Number 3)

THE Common Seal of THE WEST SUSSEX COUNTY COUNCIL was hereto affixed the TENTH

day of

MARCH

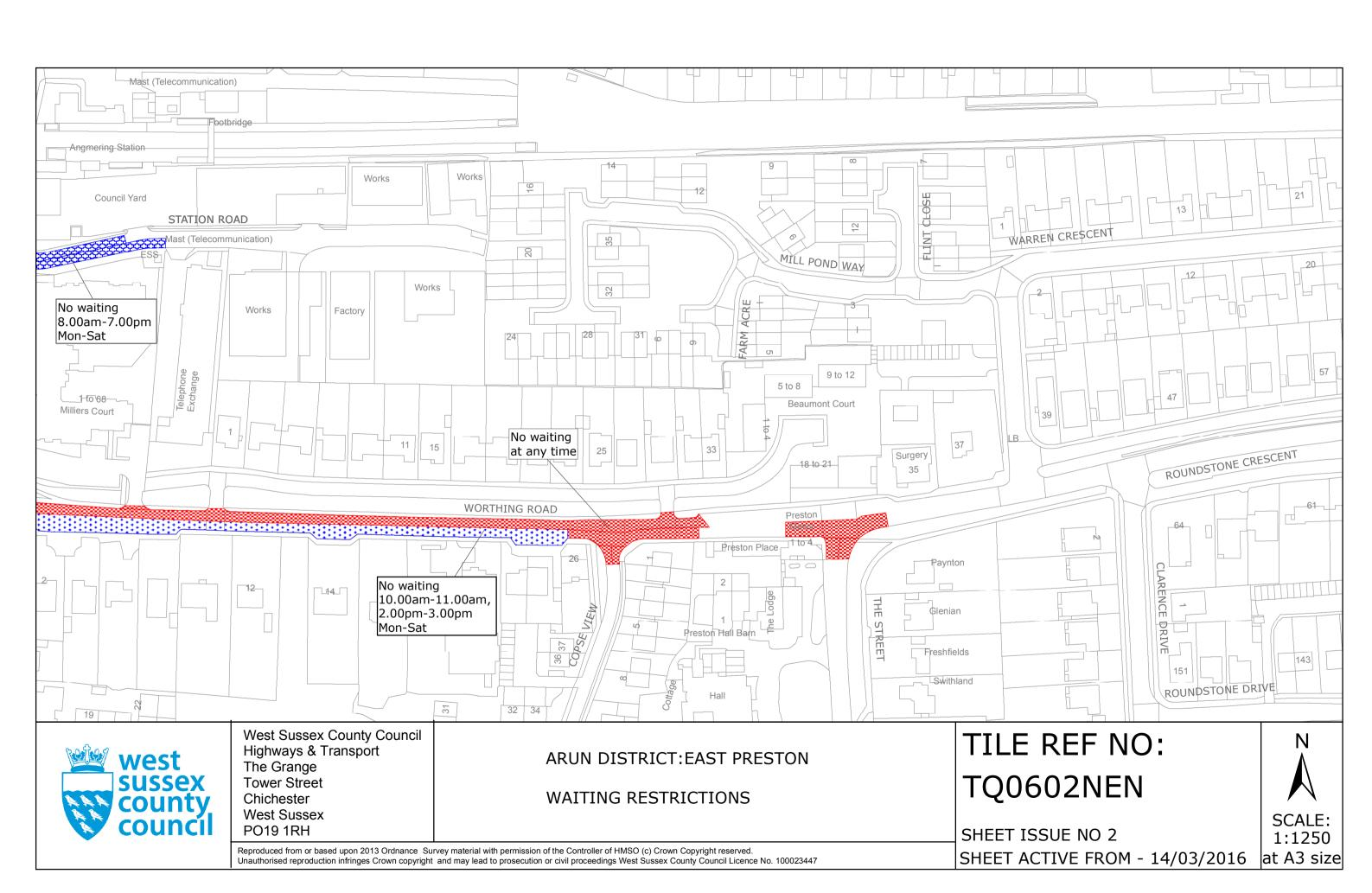
2016

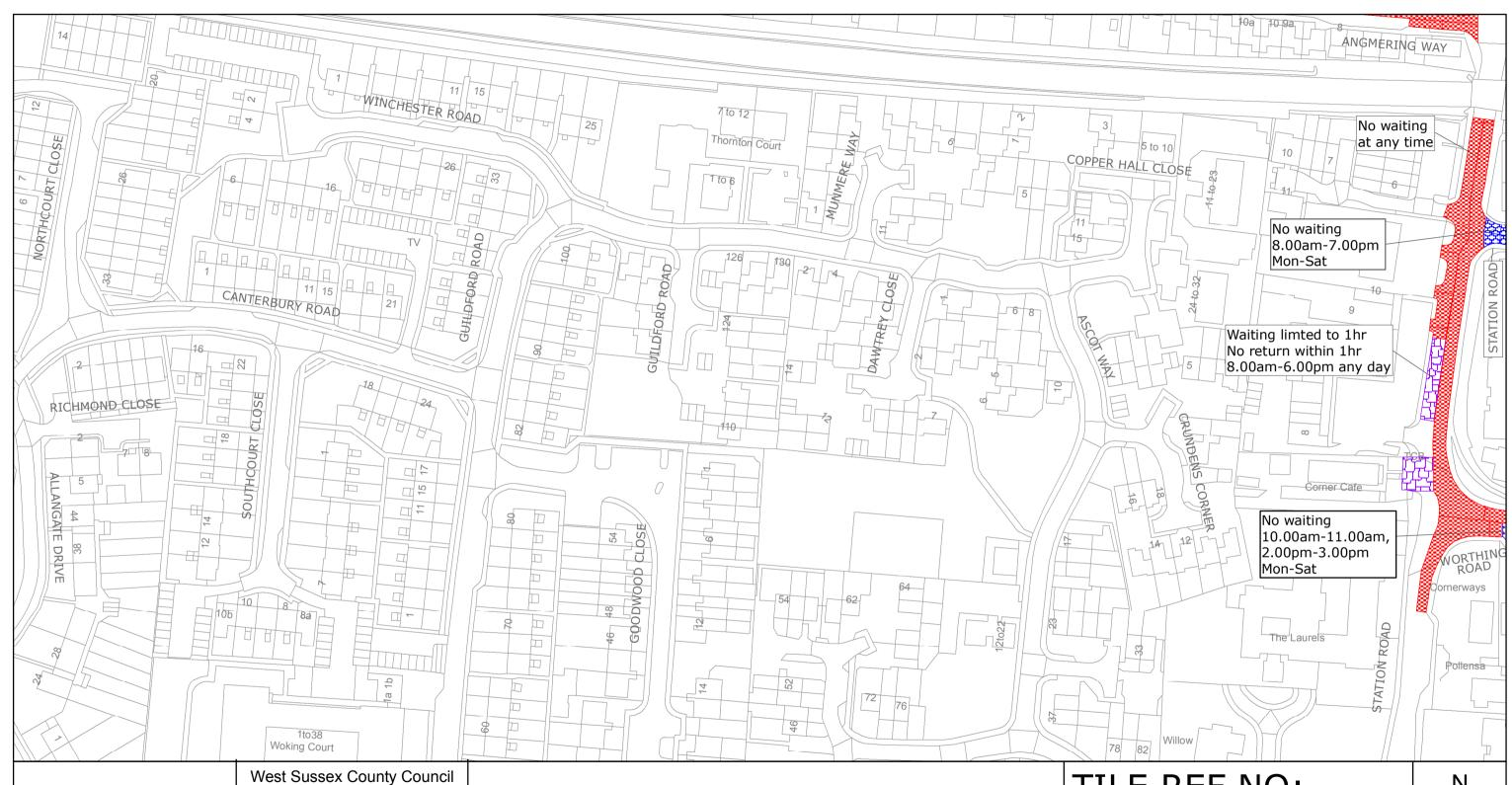
Authorised Signatory

JEA-1003-MM

CONDICTO CONTRACTOR OF THE PROPERTY OF THE PRO

04/08 DELECATED AUTHORITY







West Sussex County Council
Highways & Transport
The Grange
Tower Street
Chichester
West Sussex
PO19 1RH

ARUN DISTRICT: EAST PRESTON AND RUSTINGTON

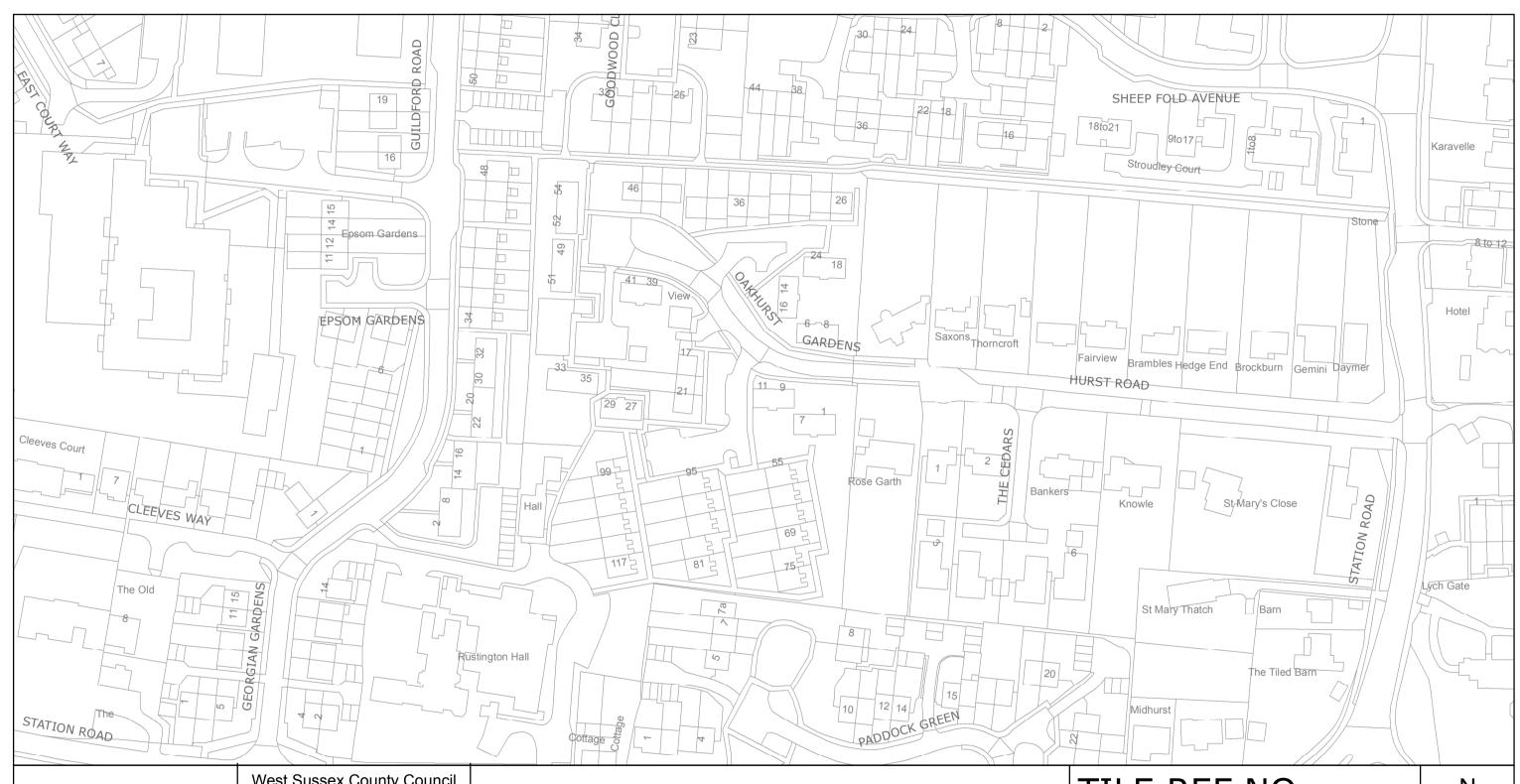
WAITING RESTRICTIONS

Reproduced from or based upon 2013 Ordnance Survey material with permission of the Controller of HMSO (c) Crown Copyright reserved.

Unauthorised reproduction infringes Crown copyright and may lead to prosecution or civil proceedings West Sussex County Council Licence No. 100023447

TILE REF NO: TQ0602NWN

SHEET ISSUE NO 3 SHEET ACTIVE FROM - 14/03/2016 SCALE: 1:1250 at A3 size





West Sussex County Council Highways & Transport The Grange Tower Street Chichester West Sussex PO19 1RH

ARUN DISTRICT: EAST PRESTON AND RUSTINGTON

NO EXISTING WAITING RESTRICTIONS

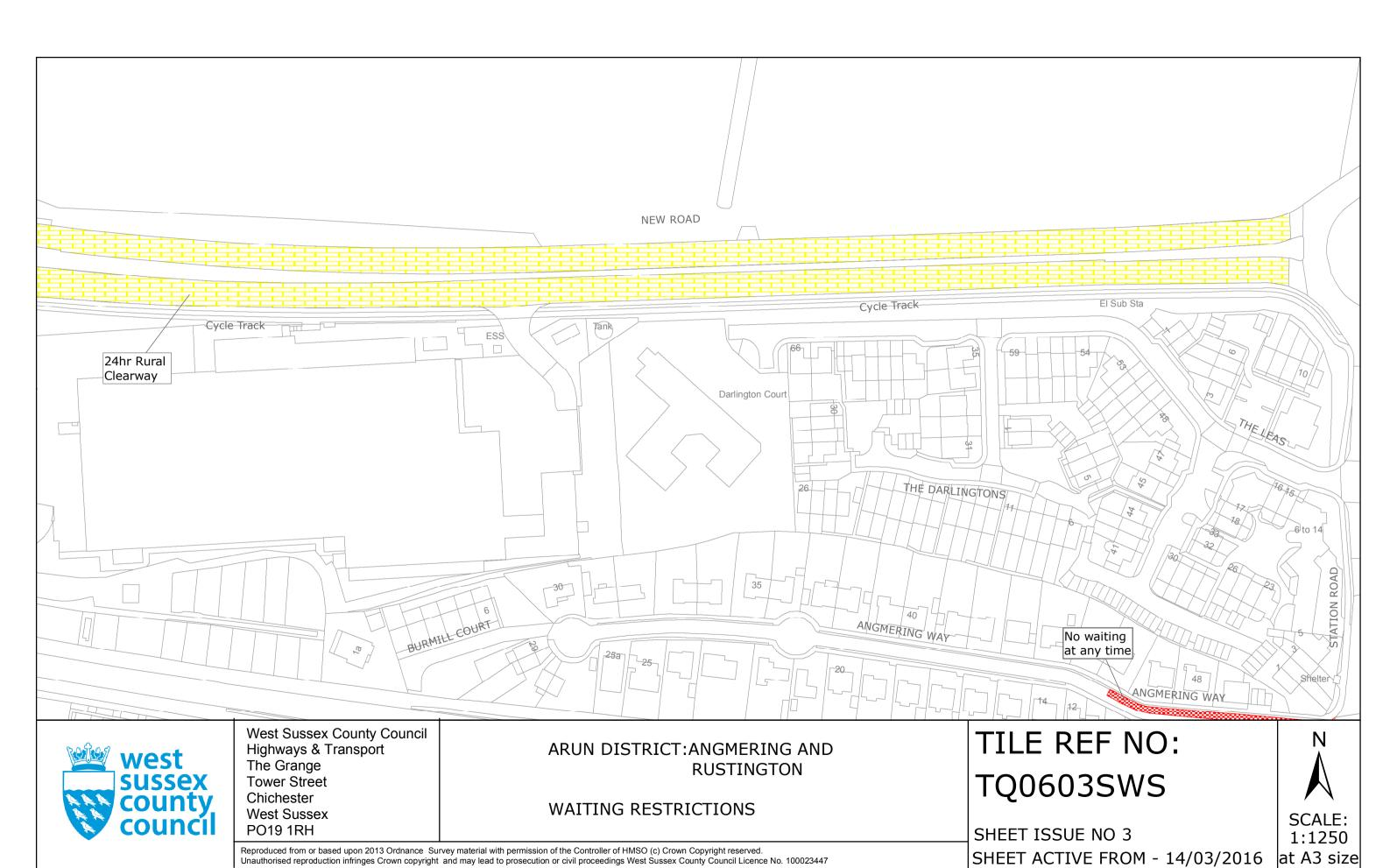
Reproduced from or based upon 2013 Ordnance Survey material with permission of the Controller of HMSO (c) Crown Copyright reserved.

Unauthorised reproduction infringes Crown copyright and may lead to prosecution or civil proceedings West Sussex County Council Licence No. 100023447

TILE REF NO: TQ0602NWS

SHEET ISSUE NO 2 SHEET ACTIVE FROM - 14/03/2016





Unauthorised reproduction infringes Crown copyright and may lead to prosecution or civil proceedings West Sussex County Council Licence No. 100023447